




See More Online

Buyers & interested parties

## KFB: Key Facts For Buyers

A Guide to This Property & the Local Area

Tuesday 23<sup>rd</sup> April 2024



#### FORFIELD ROAD, COVENTRY, CV6

Price Estimate: £265,000

#### Walmsley's The Way to Move

18a Earlsdon Street, Earlsdon, Coventry, CV5 6EG 0330 1180062

mark@walmsleysthewaytomove.co.uk www.walmsleysthewaytomove.co.uk





## Introduction Our Comments



#### **Dear Buyers & interested parties**

#### Your property details in brief......

Immaculate three bedroom terraced home

Garage transformed into Garden room/studio/office

Spacious & versatile home in popular Coundon locale

Sitting dining room & extended, full width kitchen

Three piece first floor bathroom & ground floor cloaks & utility

Landscaped gardens with rear access & sitting areas

Dropped curb and driveway parking for two

EPC Rating D, Total 1096 Sq.ft. or 101Sq.m

These details do not form part of any legally binding contract or offer and are presented as an indicator of the property key features.

For all enquiries, questions, queries and concerns please contact us on

sales@walmsleysthewaytomove.co.uk or 0330 1180 062

### Property **Overview**







#### **Property**

Terraced Type:

**Bedrooms:** 3

Floor Area:  $904 \text{ ft}^2 / 84 \text{ m}^2$ 

0.05 acres Plot Area: 1930-1949 Year Built: **Council Tax:** Band B **Annual Estimate:** £1,786 **Title Number:** WK25916

**UPRN:** 100070648843

£226 Last Sold £/ft<sup>2</sup>: **Price Estimate:** £265,000 Tenure: Freehold

#### **Local Area**

**Local Authority:** Coventry **Conservation Area:** No

Flood Risk:

• Rivers & Seas

Surface Water

Very Low Low

**Estimated Broadband Speeds** 

(Standard - Superfast - Ultrafast)

**70** mb/s

1000 mb/s mb/s







#### **Mobile Coverage:**

(based on calls indoors)











Satellite/Fibre TV Availability:















	Forfield Road, CV6	En	ergy rating
	Valid until 26.09.2026		
Score	Energy rating	Current	Potential
92+	A		
81-91	В		82   B
69-80	C		
55-68	D	65   D	
39-54	E		
21-38	F		
1-20	G		

## Property **EPC - Additional Data**



#### **Additional EPC Data**

**Property Type:** House

**Build Form:** Mid-Terrace

**Transaction Type:** Marketed sale

**Energy Tariff:** Single

Main Fuel: Mains gas (not community)

Main Gas: Yes

Flat Top Storey: No

**Top Storey:** 0

**Glazing Type:** Double glazing, unknown install date

**Previous Extension:** 1

**Open Fireplace:** 0

**Ventilation:** Natural

Walls: Solid brick, as built, no insulation (assumed)

Walls Energy: Very Poor

**Roof:** Pitched, no insulation (assumed)

**Roof Energy:** Very Poor

**Main Heating:** Boiler and radiators, mains gas

Main Heating Controls:

Programmer, room thermostat and TRVs

**Hot Water System:** From main system

**Hot Water Energy** 

**Efficiency:** 

Good

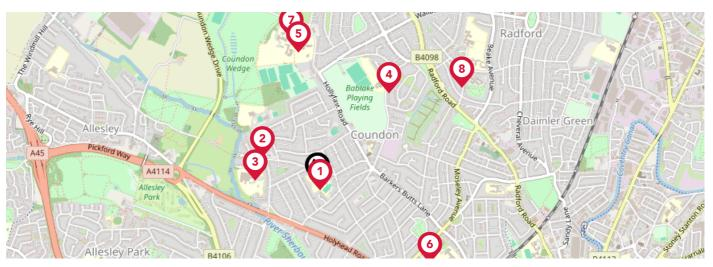
**Lighting:** Low energy lighting in 50% of fixed outlets

Floors: Suspended, no insulation (assumed)

**Total Floor Area:** 84 m<sup>2</sup>

# Area **Schools**





		Nursery	Primary	Secondary	College	Private
1	Coundon Primary School Ofsted Rating: Good   Pupils: 598   Distance:0.03		<b>✓</b>			
2	Kingsbury Academy Ofsted Rating: Requires Improvement   Pupils: 83   Distance: 0.28		$\checkmark$			
3	Sherbourne Fields School Ofsted Rating: Outstanding   Pupils: 173   Distance:0.28			$\checkmark$		
4	Christ The King Catholic Primary School Ofsted Rating: Good   Pupils: 454   Distance:0.52		$\checkmark$			
5	Hollyfast Primary School Ofsted Rating: Good   Pupils: 603   Distance:0.6		<b>✓</b>			
6	Moseley Primary School Ofsted Rating: Good   Pupils: 495   Distance:0.62		<b>⊘</b>			
7	Coundon Court Ofsted Rating: Good   Pupils: 1702   Distance: 0.67			$\checkmark$		
8	Hill Farm Academy Ofsted Rating: Good   Pupils: 574   Distance:0.78		<b>✓</b>			

# Area **Schools**



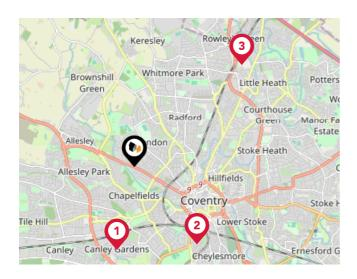


		Nursery	Primary	Secondary	College	Private
9	St Augustine's Catholic Primary School Ofsted Rating: Good   Pupils: 422   Distance:0.78		$\checkmark$			
10	St Christopher Primary School Ofsted Rating: Good   Pupils: 459   Distance:0.79		igstar			
<b>(1)</b>	Radford Primary Academy Ofsted Rating: Requires Improvement   Pupils: 220   Distance:0.81		$\checkmark$			
12	Bablake Junior and Pre-prep School Ofsted Rating: Not Rated   Pupils: 369   Distance:0.94		$\checkmark$			
13	Bablake School Ofsted Rating: Not Rated   Pupils: 771   Distance:0.94			$\checkmark$		
14	Whoberley Hall Primary School Ofsted Rating: Good   Pupils: 212   Distance:0.96		<b>V</b>			
<b>1</b> 5	St John's Church of England Academy Ofsted Rating: Good   Pupils: 212   Distance:0.99		<b>✓</b>			
16	All Souls' Catholic Primary School Ofsted Rating: Good   Pupils: 240   Distance:1.04		$\checkmark$			

### Area

### **Transport (National)**





#### National Rail Stations

Pin	Name	Distance
1	Canley Rail Station	1.54 miles
2	Coventry Rail Station	1.8 miles
3	Coventry Arena Rail Station	2.68 miles



#### Trunk Roads/Motorways

Pin	Name	Distance
1	M6 J3	3.5 miles
2	M6 J2	4.93 miles
3	M6 J3A	7.15 miles
4	M42 J6	7.34 miles
5	M6 J4	7.86 miles



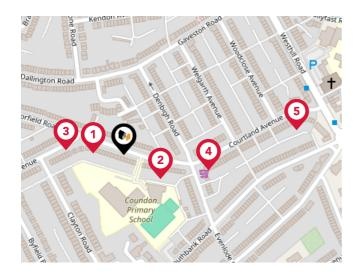
#### Airports/Helipads

Pin	Name	Distance
1	Coventry Airport	4.6 miles
2	Birmingham International Airport	8.35 miles
3	East Midlands Airport	29.43 miles
4	London Oxford Airport	41.82 miles

### Area

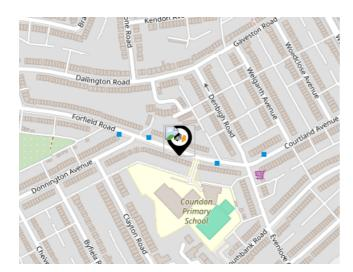
### **Transport (Local)**





#### Bus Stops/Stations

Pin	Name	Distance
1	Donnington Avenue	0.03 miles
2	Coundon Jun & Inf School	0.05 miles
3	Donnington Avenue	0.07 miles
4	Evenlode Crescent	0.1 miles
5	Westhill Rd	0.2 miles



#### **Local Connections**

Pin	Name	Distance
1	Birmingham Intl Rail Station (Air-Rail Link)	8.1 miles

# Market<br/> **Sold in Street**



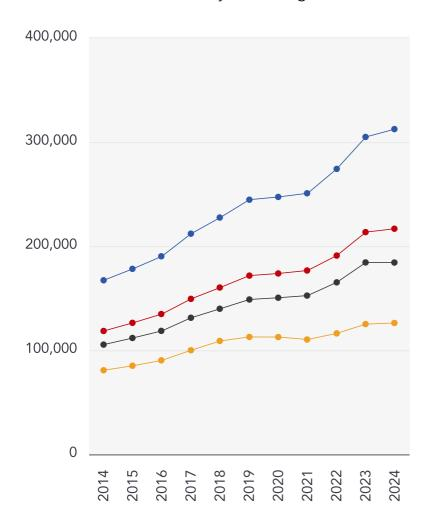
30, Forfield Road,	Coventry CV6	1FR			Terraced House
Last Sold Date:	03/08/2018	27/01/2006			Terracea riouse
Last Sold Price:	£204,950	£114,950			
		1 '			
10, Forfield Road,	Coventry, CV6	1FR			Terraced House
Last Sold Date:	28/04/2017	24/07/2012	26/03/1999		
Last Sold Price:	£160,000	£118,000	£50,000		
26, Forfield Road,	Coventry, CV6	1FR			Terraced House
Last Sold Date:	23/02/2017	17/03/2006	19/07/2002		
Last Sold Price:	£178,000	£120,000	£52,000		
16, Forfield Road,	Coventry, CV6	1FR			Terraced House
Last Sold Date:	08/04/2016	13/04/2007	09/01/2004	29/04/1998	
Last Sold Price:	£160,000	£124,000	£106,000	£46,950	
		1	,	1 '	-
12, Forfield Road,		1			Terraced House
Last Sold Date:	31/03/2016	22/11/2013			
Last Sold Price:	£135,000	£116,000			
32, Forfield Road,	Coventry, CV6	1FR			Terraced House
Last Sold Date:	06/02/2015				
Last Sold Price:	£135,000				
48, Forfield Road,	Coventry CVA	4 F.D.			Terraced House
, I of ficial Roda,	Coveniuy, Cvo	IFK			rerraced nouse
Last Sold Date:	23/11/2012	30/09/2009	26/08/2005	23/11/2001	Terraced House
		1	26/08/2005 £144,500	23/11/2001 £85,000	Terraced House
Last Sold Date: Last Sold Price:	23/11/2012 £150,000	30/09/2009 £148,500			
Last Sold Date:	23/11/2012 £150,000 Coventry, CV6	30/09/2009 £148,500	£144,500	£85,000	Terraced House
Last Sold Date: Last Sold Price: 44, Forfield Road,	23/11/2012 £150,000	30/09/2009 £148,500		£85,000	
Last Sold Date: Last Sold Price:  44, Forfield Road, Last Sold Date: Last Sold Price:	23/11/2012 £150,000 Coventry, CV6 26/01/2007 £139,000	30/09/2009 £148,500 <b>1FR</b> 30/06/2004 £117,950	£144,500	£85,000	Terraced House
Last Sold Date: Last Sold Price:  44, Forfield Road, Last Sold Date: Last Sold Price:  34, Forfield Road,	23/11/2012 £150,000 Coventry, CV6 26/01/2007 £139,000 Coventry, CV6	30/09/2009 £148,500 <b>1FR</b> 30/06/2004 £117,950	£144,500 25/06/2004 £112,000	£85,000	
Last Sold Date: Last Sold Price:  44, Forfield Road, Last Sold Date: Last Sold Price:  34, Forfield Road, Last Sold Date:	23/11/2012 £150,000 Coventry, CV6 26/01/2007 £139,000 Coventry, CV6 30/08/2002	30/09/2009 £148,500 <b>1FR</b> 30/06/2004 £117,950 <b>1FR</b> 05/12/2000	£144,500  25/06/2004 £112,000  22/04/1996	£85,000	Terraced House
Last Sold Date: Last Sold Price:  44, Forfield Road, Last Sold Date: Last Sold Price:  34, Forfield Road,	23/11/2012 £150,000 Coventry, CV6 26/01/2007 £139,000 Coventry, CV6	30/09/2009 £148,500 <b>1FR</b> 30/06/2004 £117,950	£144,500 25/06/2004 £112,000	£85,000	Terraced House
Last Sold Date: Last Sold Price:  44, Forfield Road, Last Sold Date: Last Sold Price:  34, Forfield Road, Last Sold Date:	23/11/2012 £150,000 Coventry, CV6 26/01/2007 £139,000 Coventry, CV6 30/08/2002 £94,000	30/09/2009 £148,500 1FR 30/06/2004 £117,950 1FR 05/12/2000 £56,000	£144,500  25/06/2004 £112,000  22/04/1996	£85,000	Terraced House
Last Sold Date: Last Sold Price:  44, Forfield Road, Last Sold Date: Last Sold Price:  34, Forfield Road, Last Sold Date: Last Sold Date: Last Sold Price:	23/11/2012 £150,000 Coventry, CV6 26/01/2007 £139,000 Coventry, CV6 30/08/2002 £94,000	30/09/2009 £148,500 1FR 30/06/2004 £117,950 1FR 05/12/2000 £56,000	£144,500  25/06/2004 £112,000  22/04/1996	£85,000	Terraced House Terraced House
Last Sold Date: Last Sold Price:  44, Forfield Road, Last Sold Date: Last Sold Price:  34, Forfield Road, Last Sold Date: Last Sold Date: Last Sold Price:  28, Forfield Road,	23/11/2012 £150,000 Coventry, CV6 26/01/2007 £139,000 Coventry, CV6 30/08/2002 £94,000 Coventry, CV6	30/09/2009 £148,500 1FR 30/06/2004 £117,950 1FR 05/12/2000 £56,000	£144,500  25/06/2004 £112,000  22/04/1996	£85,000	Terraced House Terraced House
Last Sold Date: Last Sold Price:  44, Forfield Road, Last Sold Date: Last Sold Price:  34, Forfield Road, Last Sold Date: Last Sold Price:  28, Forfield Road, Last Sold Date:	23/11/2012 £150,000 Coventry, CV6 26/01/2007 £139,000 Coventry, CV6 30/08/2002 £94,000 Coventry, CV6 13/05/2002 £80,000	30/09/2009 £148,500 1FR 30/06/2004 £117,950 1FR 05/12/2000 £56,000	£144,500  25/06/2004 £112,000  22/04/1996	£85,000	Terraced House Terraced House
Last Sold Date: Last Sold Price:  44, Forfield Road, Last Sold Date: Last Sold Price:  34, Forfield Road, Last Sold Date: Last Sold Price:  28, Forfield Road, Last Sold Price:  Last Sold Price:	23/11/2012 £150,000 Coventry, CV6 26/01/2007 £139,000 Coventry, CV6 30/08/2002 £94,000 Coventry, CV6 13/05/2002 £80,000	30/09/2009 £148,500 1FR 30/06/2004 £117,950 1FR 05/12/2000 £56,000	£144,500  25/06/2004 £112,000  22/04/1996	£85,000	Terraced House  Terraced House  Terraced House
Last Sold Date: Last Sold Price:  44, Forfield Road, Last Sold Date: Last Sold Price:  34, Forfield Road, Last Sold Date: Last Sold Price:  28, Forfield Road, Last Sold Price:  28, Forfield Road, Last Sold Price: Last Sold Price:	23/11/2012 £150,000  Coventry, CV6 26/01/2007 £139,000  Coventry, CV6 30/08/2002 £94,000  Coventry, CV6 13/05/2002 £80,000  Coventry, CV6	30/09/2009 £148,500 1FR 30/06/2004 £117,950 1FR 05/12/2000 £56,000	£144,500  25/06/2004 £112,000  22/04/1996	£85,000	Terraced House  Terraced House  Terraced House
Last Sold Date: Last Sold Price:  44, Forfield Road, Last Sold Date: Last Sold Price:  34, Forfield Road, Last Sold Date: Last Sold Price:  28, Forfield Road, Last Sold Date: Last Sold Price:  22, Forfield Road, Last Sold Price:  22, Forfield Road, Last Sold Price: Last Sold Price:	23/11/2012 £150,000  Coventry, CV6 26/01/2007 £139,000  Coventry, CV6 30/08/2002 £94,000  Coventry, CV6 13/05/2002 £80,000  Coventry, CV6 30/07/1999 £58,000	30/09/2009 £148,500 1FR 30/06/2004 £117,950 1FR 05/12/2000 £56,000 1FR	£144,500  25/06/2004 £112,000  22/04/1996	£85,000	Terraced House  Terraced House  Terraced House
Last Sold Date: Last Sold Price:  44, Forfield Road, Last Sold Date: Last Sold Price:  34, Forfield Road, Last Sold Date: Last Sold Price:  28, Forfield Road, Last Sold Date: Last Sold Price:  22, Forfield Road, Last Sold Date: Last Sold Date: Last Sold Date:	23/11/2012 £150,000  Coventry, CV6 26/01/2007 £139,000  Coventry, CV6 30/08/2002 £94,000  Coventry, CV6 13/05/2002 £80,000  Coventry, CV6 30/07/1999 £58,000	30/09/2009 £148,500 1FR 30/06/2004 £117,950 1FR 05/12/2000 £56,000 1FR	£144,500  25/06/2004 £112,000  22/04/1996	£85,000	Terraced House  Terraced House  Terraced House
Last Sold Date: Last Sold Price:  44, Forfield Road, Last Sold Date: Last Sold Price:  34, Forfield Road, Last Sold Date: Last Sold Price:  28, Forfield Road, Last Sold Date: Last Sold Price:  22, Forfield Road, Last Sold Price:  48, Forfield Road, Cast Sold Price:  8, Forfield Road, Cast Sold Price:	23/11/2012 £150,000  Coventry, CV6  26/01/2007  £139,000  Coventry, CV6  30/08/2002  £94,000  Coventry, CV6  13/05/2002  £80,000  Coventry, CV6  30/07/1999  £58,000  Coventry, CV6 1	30/09/2009 £148,500 1FR 30/06/2004 £117,950 1FR 05/12/2000 £56,000 1FR	£144,500  25/06/2004 £112,000  22/04/1996	£85,000	Terraced House  Terraced House  Terraced House

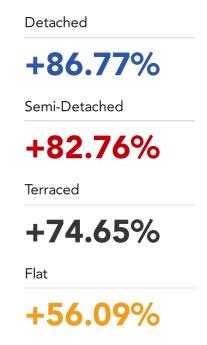
**NOTE:** In this list we display up to 6 most recent sales records per property, since 1995.

## Market House Price Statistics



#### 10 Year History of Average House Prices by Property Type in CV6





## Walmsley's The Way to Move **Testimonials**



#### **Testimonial 1**



"Out of all of the realtors/estate agents I've dealt with, Mark has been the most honest, knowledgeable and straightforward." - LinkedIn

**Testimonial 2** 



"A pleasure to deal with." - LinkedIn

**Testimonial 3** 



"Great photography and video." - LinkedIn

**Testimonial 4** 



"No pushy sales pitch, just relaxed knowledge transfer." - LinkedIn



/walmsleysthewaytomove



/walmsleysthewaytomove/



/walmsleysthewaytomove

## Agent **Disclaimer**



#### Important - Please Read

These particulars do not constitute any part of an offer or contract. All statements in these details are made without liability on the part of Walmsley's The Way to Move or the seller.

They should not be relied upon as a statement or representation of fact and, although believed to be correct, are not guaranteed and form no part of an offer or contract. Any intending buyers must satisfy themselves as to their correctness.

Please note that all appliances and heating systems are not tested by Walmsley's The Way to Move and therefore no warranties can be given as to their good working order.

# Walmsley's The Way to Move **Data Quality**

We are committed to comprehensive property data being made available upfront to make the home buying and selling process quicker, easier and cheaper. This is why we have partnered with Sprift, the UK's leading supplier of property-specific data.



## Contains public sector information licensed under the Open Government License v3.0

The information contained within this report is for general information purposes only and to act as a guide to the best way to market your property for the asking price.

Sprift Technologies Ltd aggregate this data from a wide variety of sources and while we endeavour to keep the information up to date and correct, we make no representations or warranties of any kind, express or implied, about the completeness, accuracy, reliability, of the information or related graphics contained within this report for any purpose.

Any reliance you place on such information is therefore strictly at your own risk. In no event will we be liable for any loss or damage including without limitation, indirect or consequential loss or damage, or any loss or damage whatsoever arising from loss of data or profits arising out of, or in connection with, the use of this report.



#### Walmsley's The Way to Move

18a Earlsdon Street, Earlsdon, Coventry,
CV5 6EG

0330 1180062

mark@walmsleysthewaytomove.co.uk www.walmsleysthewaytomove.co.uk





















