




See More Online

Buyers & Interested Parties **KFB:** Key Facts For Buyers A Guide to This Property & the Local Area **Monday 21st October 2024**



HIGHLAND ROAD, COVENTRY, CV5

Price Estimate : £195,000

Walmsley's The Way to Move

18a Earlsdon Street, Earlsdon, Coventry, CV5 6EG 0330 1180062 mark@walmsleysthewaytomove.co.uk www.walmsleysthewaytomove.co.uk





Introduction Our Comments



Dear Buyers & Interested Parties

A key facts guide for buyers & interested parties

A much loved terraced home with landscaped South facing rear gardens Two double bedrooms & two reception rooms Ground floor wet room with hand basin & WC Hallway & stunning fireplace to bay fronted front sitting room Well equipped kitchen with rear lobby to gardens In need of some modernisation but gas centrally heated & double glazed Earlsdon location close to Hearsall Common, A45 & local schooling EPC rating TBC, Total Dimensions 724 Sq. Ft or 67 Sq.M "This information is provided as a guide and all information should be counter checked by your

conveyancer during the legal process".

Property **Overview**





Property

Туре:	Terraced
Bedrooms:	2
Plot Area:	0.02 acres
Council Tax :	Band A
Annual Estimate:	£1,530
Title Number:	WM294080

Price Estimate: Tenure:

£195,000 Freehold

Local Area

Local Authority:	Coventry
Conservation Area:	No
Flood Risk:	
• Rivers & Seas	No Risk
Surface Water	Very Low

sk

ow

Estimated Broadband Speeds (Standard - Superfast - Ultrafast)





A



Mobile Coverage:

(based on calls indoors)



Satellite/Fibre TV Availability:



Area Schools



Allesley Park	B4106	Lake View Pärk	2 2 2 2 2 2 3 3 3 3 3 3	B4113 3) 2	Hillfields
Broad Lane	Whoberley Broad Lane	Chapelfields	Spon End	Coventry	A428 Coventry University
	Coventry Business Park	Construction of the second		S S S S S	Lower Stoke

		Nursery	Primary	Secondary	College	Private
•	Earlsdon Primary School Ofsted Rating: Good Pupils: 423 Distance:0.18					
2	Hearsall Community Academy Ofsted Rating: Good Pupils: 466 Distance:0.24					
3	All Souls' Catholic Primary School Ofsted Rating: Good Pupils: 239 Distance:0.34					
4	Spon Gate Primary School Ofsted Rating: Good Pupils: 260 Distance:0.67					
5	King Henry VIII School Ofsted Rating: Not Rated Pupils: 802 Distance:0.71					
6	St Osburg's Catholic Primary School Ofsted Rating: Good Pupils: 228 Distance:0.91					
Ø	Bablake School Ofsted Rating: Not Rated Pupils: 1048 Distance:1					
8	Moseley Primary School Ofsted Rating: Good Pupils: 502 Distance:1.01					

Area Schools



Four Oaks	Allesley 13 ndor	E	nor Farm state
Berkswell	Allesley 22 2 hapelfields Tile Hill	12 15 Fields Coventry Stoke	Clifford Park toke Hill B4428 Binley
Balsall Common	Canley Canley Gardens Westwood Heath Cannon Park	0 Willenh	ord Grange Binley Woods
Burton Gree	Gree	e Finham Tollbar Baginton	End Wolston

		Nursery	Primary	Secondary	College	Private
9	Whoberley Hall Primary School Ofsted Rating: Good Pupils: 240 Distance:1.01					
10	Stivichall Primary School Ofsted Rating: Good Pupils: 534 Distance:1.04					
(1)	St Christopher Primary School Ofsted Rating: Good Pupils: 458 Distance:1.14					
12	Barr's Hill School Ofsted Rating: Outstanding Pupils: 995 Distance:1.2					
13	Manor Park Primary School Ofsted Rating: Good Pupils: 727 Distance:1.28					
14	Coundon Primary School Ofsted Rating: Good Pupils: 544 Distance:1.33		V			
(15)	Eden Girls' School Coventry Ofsted Rating: Outstanding Pupils: 609 Distance:1.36					
16	Finham Park School Ofsted Rating: Outstanding Pupils: 1711 Distance:1.38					

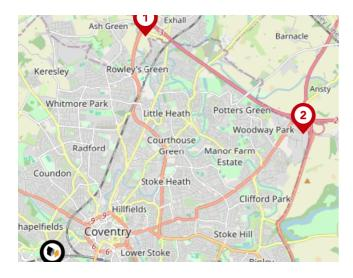
Area Transport (National)





National Rail Stations

Pin	Name	Distance
•	Canley Rail Station	0.6 miles
2	Coventry Rail Station	0.78 miles
3	Tile Hill Rail Station	2.67 miles



Lichfield Uchfield Uchfield Ucicester Wolverhampton Bir mingl 2 1 Worcester Gloucester 4

Trunk Roads/Motorways

Pin	Name	Distance
1	M6 J3	4.56 miles
2	M6 J2	5.17 miles
3	M40 J14	10.29 miles
4	M40 J15	10.36 miles
5	M6 J3A	8.15 miles

Airports/Helipads

Pin	Name	Distance
1	Baginton	3.43 miles
2	Birmingham Airport	9.05 miles
3	East Mids Airport	30.6 miles
4	Kidlington	40.55 miles

Area Transport (Local)





Bus Stops/Stations

Pin	Name	Distance
	Highland Road	0.09 miles
2	Kingston Road	0.16 miles
3	Queensland Ave	0.21 miles
4	Poplar Road	0.2 miles
5	Earlsdon Library	0.18 miles



Local Connections

Pin	Name	Distance
	Birmingham Intl Rail Station (Air-Rail Link)	8.78 miles

Market Sold in Street



35, Highland Road,	Coventry, CV5	6GO				Terraced House
Last Sold Date:	25/06/2024	30/03/2007	29/01/1996			
Last Sold Price:	£180,000	£160,000	£35,000			
						T 111
63, Highland Road,		1				Terraced House
Last Sold Date:	11/04/2024	21/07/2017	04/08/2014	30/05/2006	13/07/2005	
Last Sold Price:	£257,500	£250,000	£205,000	£168,000	£119,995	
19, Highland Road,	Coventry, CV5	6GQ				Terraced House
Last Sold Date:	05/04/2024					
Last Sold Price:	£230,000					
43, Highland Road,	Coventry, CV5	6GQ				Terraced House
Last Sold Date:	07/04/2021	12/02/2010	25/09/1997			
Last Sold Price:	£175,000	£122,000	£41,250			
39, Highland Road,	Coventry CV5	660				Terraced House
Last Sold Date:	14/10/2020					
Last Sold Price:	£220,000					
31, Highland Road,		1				Terraced House
Last Sold Date:	27/11/2019	26/11/2019	31/01/2013	24/08/1999	20/10/1997	
Last Sold Price:	£260,000	£270,000	£160,000	£77,950	£63,000	
51, Highland Road,	Coventry, CV5	6GQ				Terraced House
Last Sold Date:	31/01/2019					
	31/01/2017					
Last Sold Price:	£157,500					
Last Sold Price: 53, Highland Road,	£157,500	6GQ				Terraced House
	£157,500	6GQ				Terraced House
53, Highland Road,	£157,500 Coventry, CV5	6GQ				Terraced House
53, Highland Road, Last Sold Date:	£157,500 Coventry, CV5 18/09/2015 £114,000					Terraced House Terraced House
53, Highland Road, Last Sold Date: Last Sold Price:	£157,500 Coventry, CV5 18/09/2015 £114,000					
53, Highland Road, Last Sold Date: Last Sold Price: 13, Highland Road,	£157,500 Coventry, CV5 18/09/2015 £114,000 Coventry, CV5					
53, Highland Road, Last Sold Date: Last Sold Price: 13, Highland Road, Last Sold Date: Last Sold Price:	£157,500 Coventry, CV5 18/09/2015 £114,000 Coventry, CV5 31/03/2015 £163,000	6GQ				Terraced House
 53, Highland Road, Last Sold Date: Last Sold Price: 13, Highland Road, Last Sold Date: Last Sold Price: 59, Highland Road, 	£157,500 Coventry, CV5 18/09/2015 £114,000 Coventry, CV5 31/03/2015 £163,000 Coventry, CV5	6GQ 6GQ				
53, Highland Road, Last Sold Date: Last Sold Price: 13, Highland Road, Last Sold Date: Last Sold Price:	£157,500 Coventry, CV5 18/09/2015 £114,000 Coventry, CV5 31/03/2015 £163,000 Coventry, CV5 28/11/2014	6GQ 6GQ 28/02/2003				Terraced House
 53, Highland Road, Last Sold Date: Last Sold Price: 13, Highland Road, Last Sold Date: Last Sold Price: 59, Highland Road, Last Sold Date: Last Sold Date: Last Sold Price: 	£157,500 Coventry, CV5 18/09/2015 £114,000 Coventry, CV5 31/03/2015 £163,000 Coventry, CV5 28/11/2014 £160,905	6GQ 6GQ 28/02/2003 £128,000				Terraced House Terraced House
 53, Highland Road, Last Sold Date: Last Sold Price: 13, Highland Road, Last Sold Date: Last Sold Price: 59, Highland Road, Last Sold Date: Last Sold Price: 11, Highland Road, 	£157,500 Coventry, CV5 18/09/2015 £114,000 Coventry, CV5 31/03/2015 £163,000 Coventry, CV5 28/11/2014 £160,905 Coventry, CV5	6GQ 6GQ 28/02/2003 £128,000				Terraced House
 53, Highland Road, Last Sold Date: Last Sold Price: 13, Highland Road, Last Sold Date: Last Sold Price: 59, Highland Road, Last Sold Date: Last Sold Price: 11, Highland Road, Last Sold Date: 	£157,500 Coventry, CV5 18/09/2015 £114,000 Coventry, CV5 31/03/2015 £163,000 Coventry, CV5 28/11/2014 £160,905 Coventry, CV5	6GQ 6GQ 28/02/2003 £128,000				Terraced House Terraced House
 53, Highland Road, Last Sold Date: Last Sold Price: 13, Highland Road, Last Sold Date: Last Sold Price: 59, Highland Road, Last Sold Date: Last Sold Price: 11, Highland Road, 	£157,500 Coventry, CV5 18/09/2015 £114,000 Coventry, CV5 31/03/2015 £163,000 Coventry, CV5 28/11/2014 £160,905 Coventry, CV5	6GQ 6GQ 28/02/2003 £128,000				Terraced House Terraced House
 53, Highland Road, Last Sold Date: Last Sold Price: 13, Highland Road, Last Sold Date: Last Sold Price: 59, Highland Road, Last Sold Date: Last Sold Price: 11, Highland Road, Last Sold Date: 	£157,500 Coventry, CV5 18/09/2015 £114,000 Coventry, CV5 31/03/2015 £163,000 Coventry, CV5 28/11/2014 £160,905 Coventry, CV5 19/09/2014 £169,950	6GQ 28/02/2003 £128,000 6GQ				Terraced House Terraced House
 53, Highland Road, Last Sold Date: Last Sold Price: 13, Highland Road, Last Sold Date: Last Sold Price: 59, Highland Road, Last Sold Date: Last Sold Price: 11, Highland Road, Last Sold Date: Last Sold Date: Last Sold Date: Last Sold Price: 	£157,500 Coventry, CV5 18/09/2015 £114,000 Coventry, CV5 31/03/2015 £163,000 Coventry, CV5 28/11/2014 £160,905 Coventry, CV5 19/09/2014 £169,950	6GQ 28/02/2003 £128,000 6GQ	12/07/1999			Terraced House Terraced House Terraced House

NOTE: In this list we display up to 6 most recent sales records per property, since 1995.

Market Sold in Street

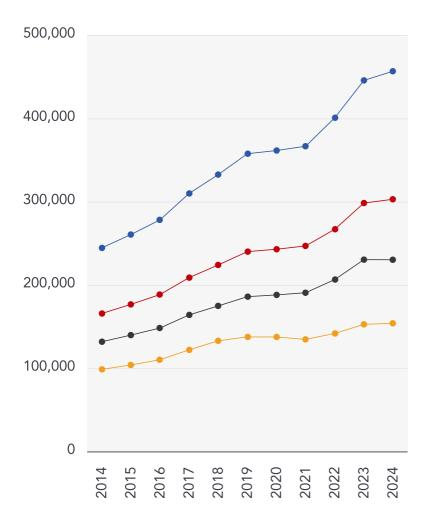


27 Linkland Deed	Course CVE	(60		Terms and Linear
37, Highland Road,		1		Terraced House
Last Sold Date:	30/09/2013	10/01/2003		
Last Sold Price:	£148,500	£111,100		
55, Highland Road,	, Coventry, CV5	6GQ		Terraced House
Last Sold Date:	26/04/2013			
Last Sold Price:	£112,000			
47, Highland Road,	, Coventry, CV5	6GQ		Terraced House
Last Sold Date:	14/05/2010	11/01/2008	26/10/1999	
Last Sold Price:	£156,000	£153,000	£48,000	
57, Highland Road,	, Coventry, CV5	6GQ		Terraced House
Last Sold Date:	03/08/2006	30/07/1999		
Last Sold Price:	£150,000	£64,950		
25, Highland Road,	, Coventry, C <u>V5</u>	6GQ		Terraced House
Last Sold Date:	31/07/2006			
Last Sold Price:	£156,000			
23, Highland Road,	, Coventry, CV5	6GQ		Terraced House
Last Sold Date:	13/04/2006			
Last Sold Price:	£71,500			
29, Highland Road,	, Coventry, CV5	6GQ		Terraced House
Last Sold Date:	17/03/2006	13/02/1998		
Last Sold Price:	£155,000	£55,500		
21, Highland Road,	, Coventry, CV5	6GQ		Terraced House
Last Sold Date:	26/08/2005	07/09/1998		
Last Sold Price:	£162,500	£67,000		
49, Highland Road,	, Coventry, CV5	6GQ		Terraced House
Last Sold Date:	07/07/2005	31/03/2004	24/03/1995	
Last Sold Price:	£133,875	£117,000	£37,000	
27, Highland Road,	, Coventry, CV5	6GQ		Terraced House
Last Sold Date:	10/10/2002			
Last Sold Price:	£112,000			
15, Highland Road,	, Coventry, CV5	6GQ		Terraced House
Last Sold Date:	31/07/2000	25/02/1998		
Last Sold Price:	£87,500	£57,000		
45, Highland Road,	, Coventry, CV5	6GQ		Terraced House
Last Sold Date:	08/03/2000			
Last Sold Price:	£58,950			
	,			

NOTE: In this list we display up to 6 most recent sales records per property, since 1995.

Market House Price Statistics





10 Year History of Average House Prices by Property Type in CV5

Detached

+86.77%

Semi-Detached

+82.76%

Terraced

+74.65%

Flat

+56.09%

Walmsley's The Way to Move **Testimonials**

Testimonial 1

"Out of all of the realtors/estate agents I've dealt with, Mark has been the most honest, knowledgeable and straightforward." - LinkedIn

Testimonial 2

"A pleasure to deal with." - LinkedIn

Testimonial 3

"Great photography and video." - LinkedIn

Testimonial 4

"No pushy sales pitch, just relaxed knowledge transfer." - LinkedIn



/walmsleysthewaytomove

/walmsleysthewaytomove



/walmsleysthewaytomove/









Agent Disclaimer



Important - Please Read

These particulars do not constitute any part of an offer or contract. All statements in these details are made without liability on the part of Walmsley's The Way to Move or the seller.

They should not be relied upon as a statement or representation of fact and, although believed to be correct, are not guaranteed and form no part of an offer or contract. Any intending buyers must satisfy themselves as to their correctness.

Please note that all appliances and heating systems are not tested by Walmsley's The Way to Move and therefore no warranties can be given as to their good working order.

Walmsley's The Way to Move **Data Quality**

We are committed to comprehensive property data being made available upfront to make the home buying and selling process quicker, easier and cheaper. This is why we have partnered with Sprift, the UK's leading supplier of propertyspecific data.



Contains public sector information licensed under the Open Government License v3.0

The information contained within this report is for general information purposes only and to act as a guide to the best way to market your property for the asking price.

Sprift Technologies Ltd aggregate this data from a wide variety of sources and while we endeavour to keep the information up to date and correct, we make no representations or warranties of any kind, express or implied, about the completeness, accuracy, reliability, of the information or related graphics contained within this report for any purpose.

Any reliance you place on such information is therefore strictly at your own risk. In no event will we be liable for any loss or damage including without limitation, indirect or consequential loss or damage, or any loss or damage whatsoever arising from loss of data or profits arising out of, or in connection with, the use of this report.



Walmsley's The Way to Move

18a Earlsdon Street, Earlsdon, Coventry, CV5 6EG 0330 1180062 mark@walmsleysthewaytomove.co.uk www.walmsleysthewaytomove.co.uk











, _____





Office for National Statistics





Valuation Office Agency

